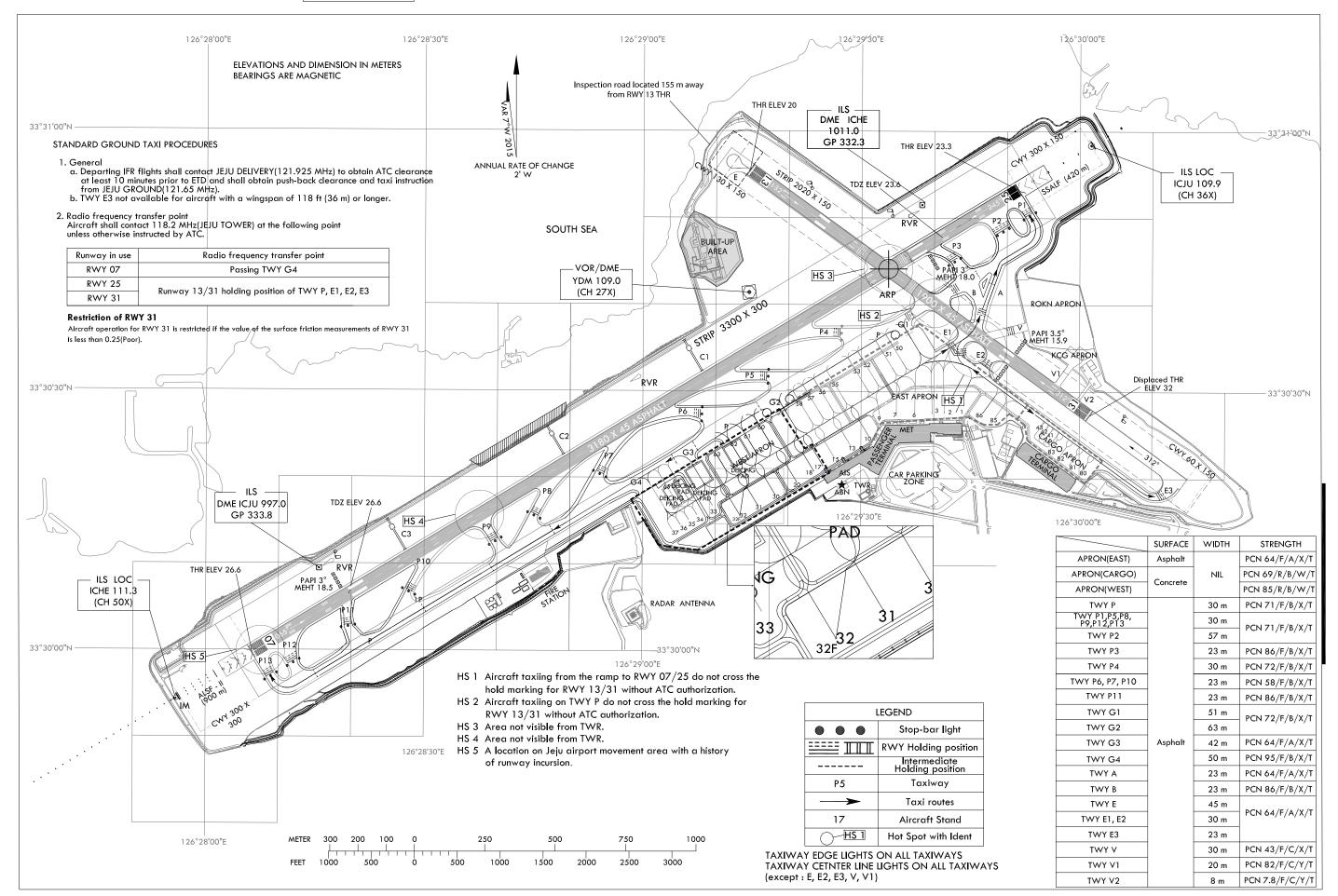
AERODROME GROUND
MOVEMENT CHART - ICAO

APRON ELEV 27 m

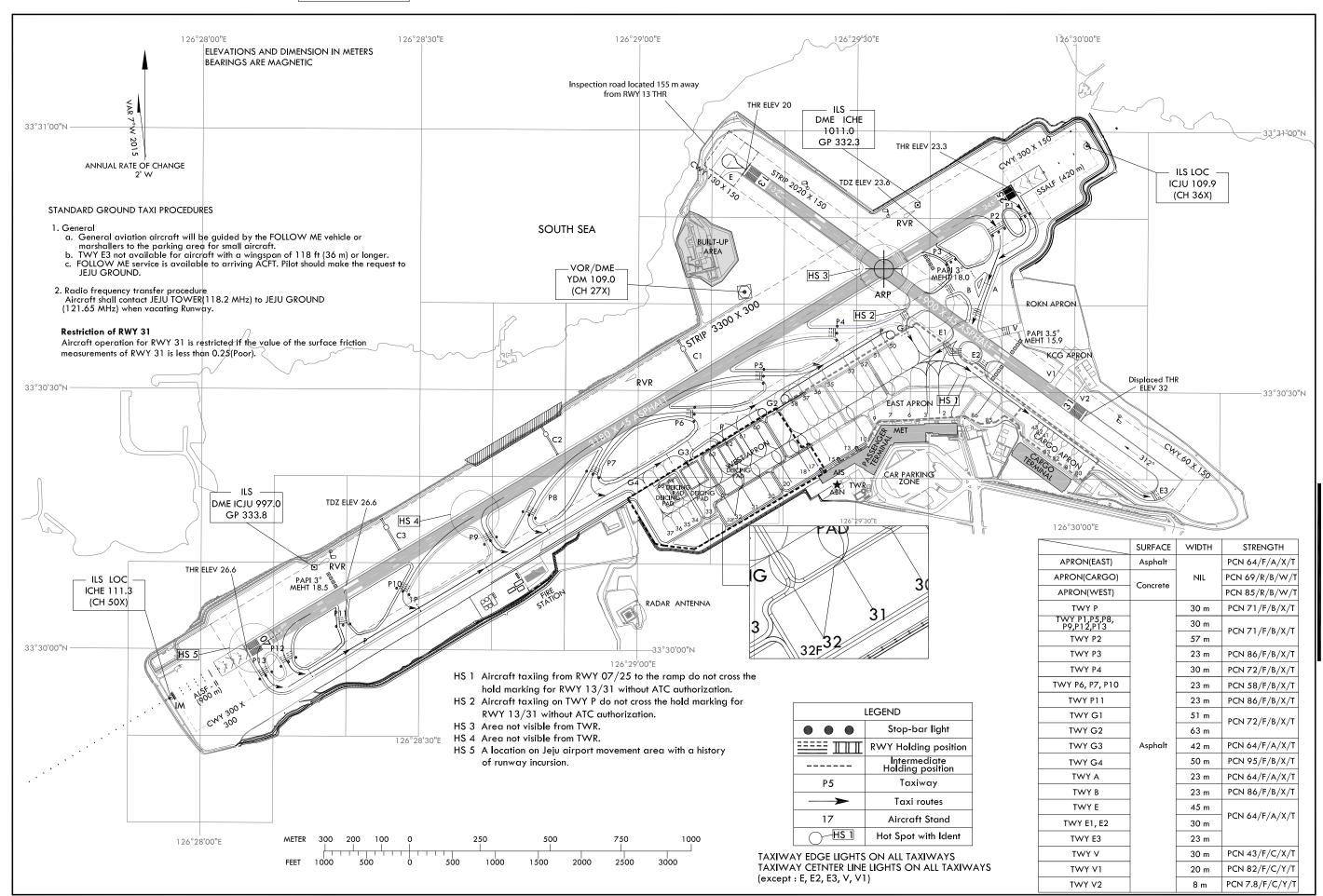
TWR 118.2 236.6 GND 121.65 JEJU / Jeju Intl RWY 07/25, RWY 31 DEPARTURE



AERODROME GROUND
MOVEMENT CHART - ICAO

APRON ELEV 27 m

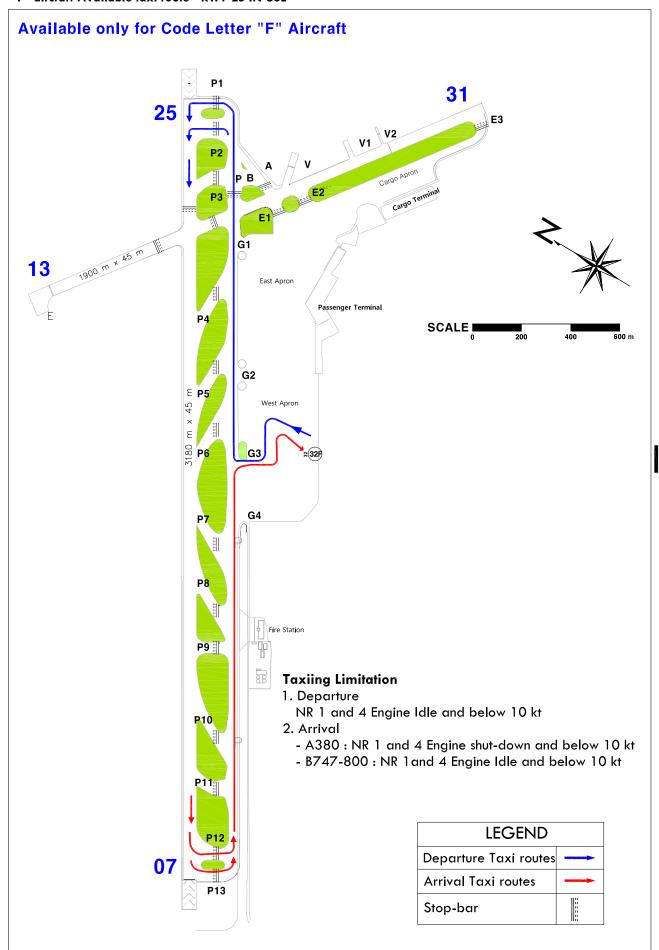
TWR 118.2 236.6 GND 121.65 JEJU / Jeju Intl RWY 07/25, RWY 31 ARRIVAL



JEJU / Jeju Intl

"F" aircraft Available taxi route - RWY 25 IN USE

JEJU TWR 118.2 JEJU GND 121.65



JEJU / Jeju Intl

"F" aircraft Available taxi route - RWY 07 IN USE

JEJU TWR 118.2 JEJU GND 121.65

